

## **Technical Committee**

### **Town of Hinesburg**

Alex Weinhagen, Director of Planning and Zoning Michael Anthony, Road Foreman

#### **CCRPC**

Jason Charest, Senior Transportation Planning Engineer
Pam Bragnan, GIS Data & IT Manager
Marshall Distell, Transportation Planner

## **Project Consultants**

#### **DuBois & King**

Chris Sargent, Project Manager Dayton Crites, Senior Planner Emily Lewis, Landscape Architect Julia Ursaki, Staff Engineer





# **Project Schedule**

October 2019 Project Kickoff

**October - December 2019** Existing Conditions Analysis

January 2020 Local Concerns Meeting

January - February 2020 Alternatives Develoment

March 2020 Alternatives Presentation to Community

**April 2020** Selecting the Preferred Alternative

May 2020 Final Report





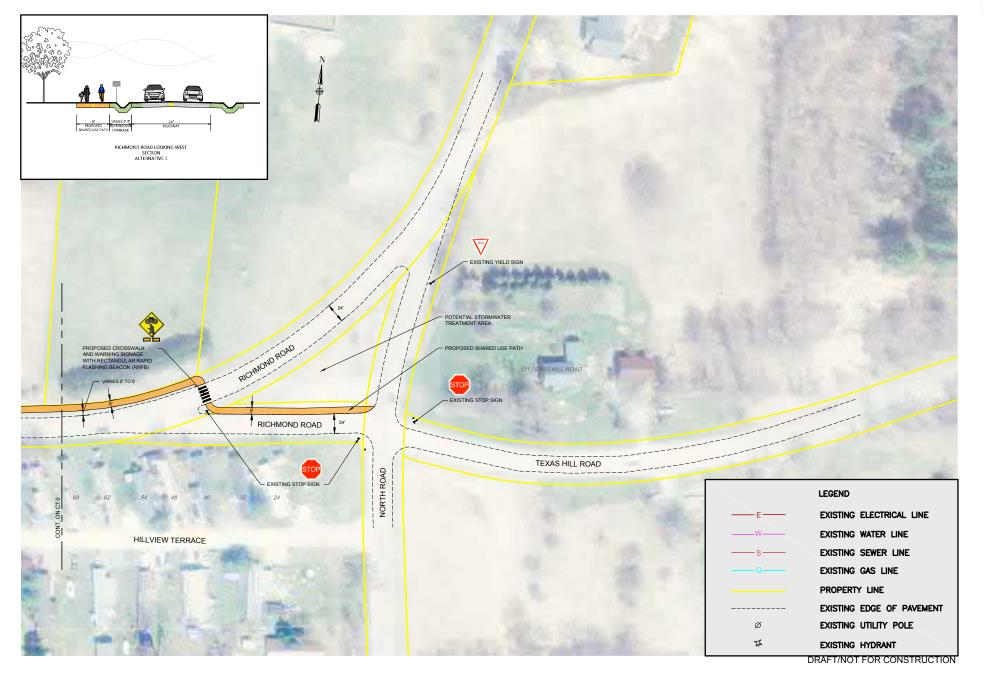





### Context



# **Project Background & Context**



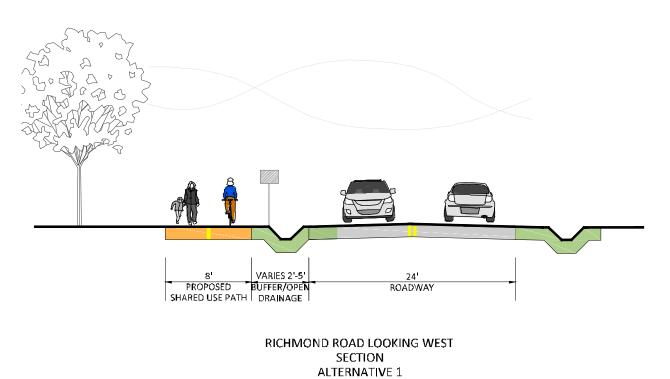




# **Project Background & Context**

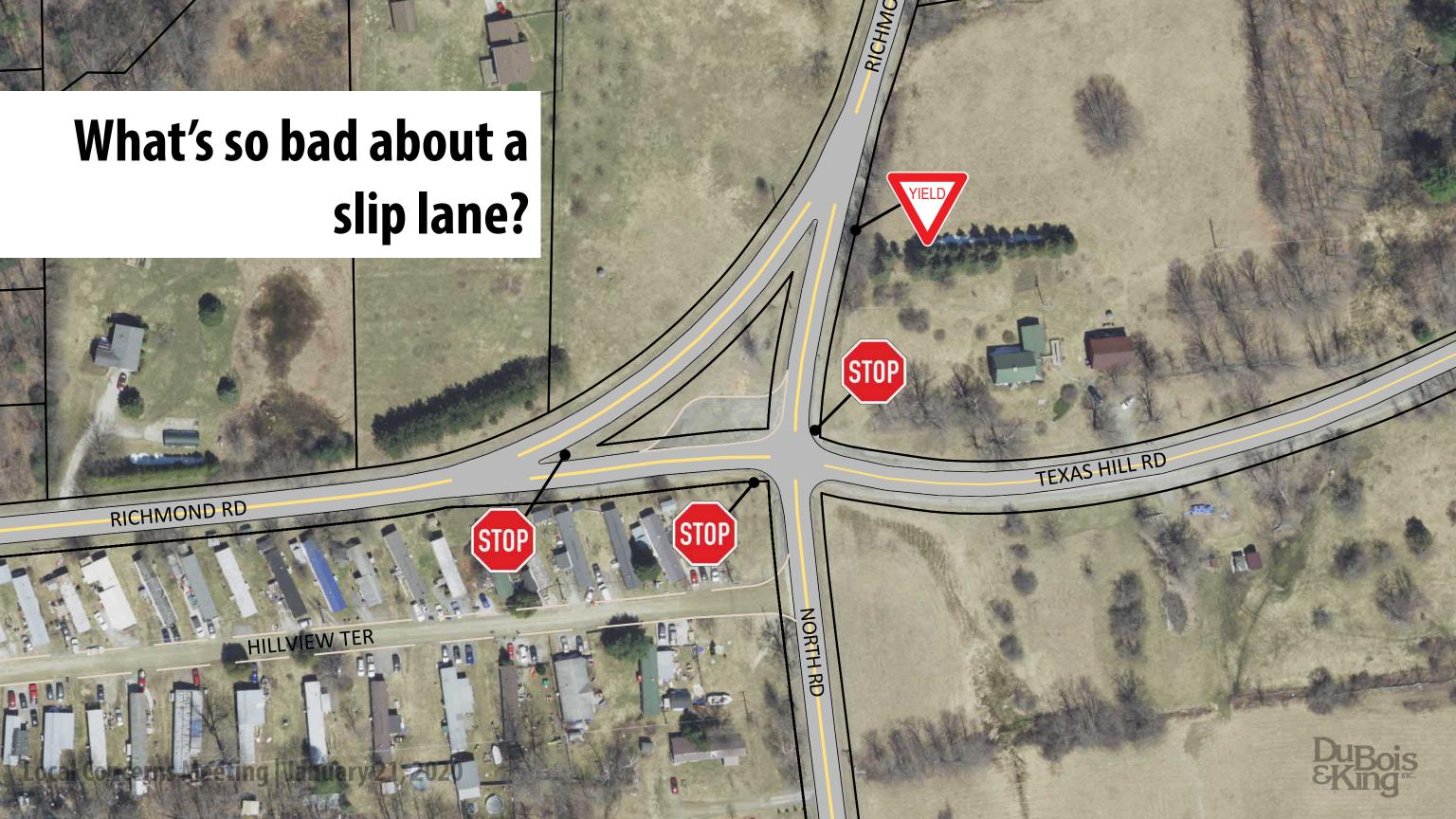


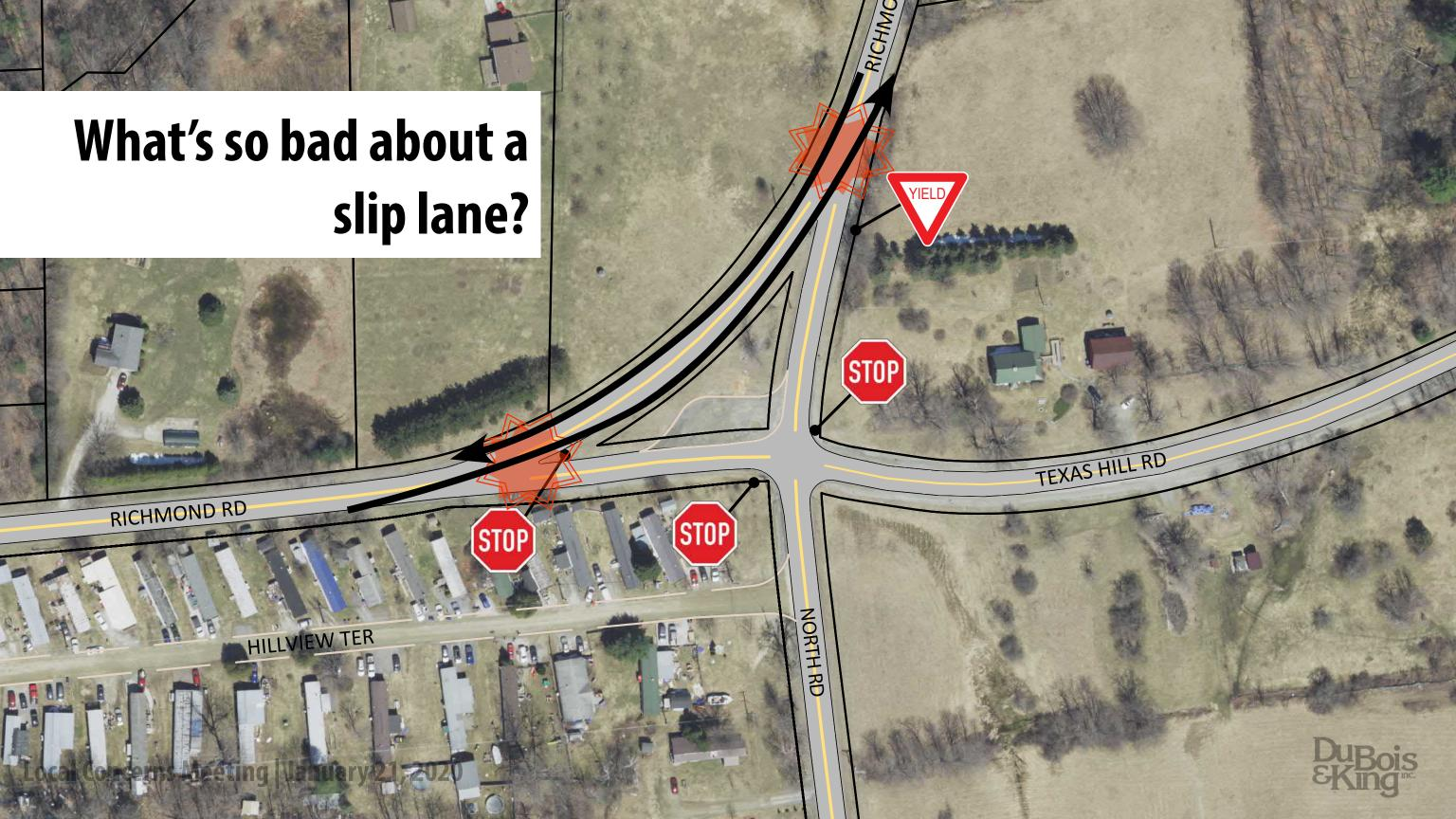
Existing road, Image from Google Maps (2011)



Shared Use Path connecting to CVU, Proposed Concept (2016)











# A Park? Community Garden? Park & Ride? Artwork?









### We Want to Hear From You.

Take the Paper Survey tonight.

Take and share the online survey.

http://bit.ly/sliplane

Stay up to date with the project website.

http://tinyurl.com/hinesburg

### Make Direct Contact with a real person.

#### **Jason Charest**

Senior Transportation Planning Engineer, CCRPC 802.861.0127 jcharest@ccrpcvt.org

#### Alex Weinhagen

Director of Planning & Zoning, Town of Hinesburg 802.482.2281 ext. 225 aweinhagen@hinesburg.org



